

Fisheries and Aquaculture 1575A Lake Rd Sandy Point, Nova Scotia BOT 1W0

novascotia.ca

Aquaculture Site Register RE# 9009

Registry File Number:	RE#9009	Туре:	Marine
Location:	Whitehead Harbour	Size:	27.28 HA
County:	Guysborough	Site Map / Boundaries:	Refer to site map
Prior Issued Aquaculture Site:	AQ#0614		

Previously Authorized Species and Methods of Cultivation			
Species Type: Common Species Name(s):		Methods of Cultivation:	
Shellfish	Blue mussel Giant sea scallop	Suspended	

Additional Species and Methods of Cultivation Eligible for Consideration ¹			
Species Type:	Common Species Name(s):	Methods of Cultivation:	
Shellfish	American oyster Bay scallop European oyster	Suspended	
Marine Plants	Sugar kelp Dulse Nori	Suspended	

¹ Subject to consultation with Federal and Provincial agencies per Subsection 40(1) of the *Aquaculture Licence and Lease Regulations*.

Site Description:

General Characteristics:

This site is located in Whitehead Harbour, South of Spears Cove and Northwest of Prices Island. The site is approximately 160m Southeast from the shoreline at the closest boundary.

Water Quality:

This site is located within an area classified as "approved" for harvesting of all species of bivalve mollusks by the Canadian Shellfish Sanitation Program as of November 30, 2023.

Water Depth:

The most recent measurement indicated that the deepest portion of the site was approximately 10m. Water depth should be confirmed by proponents at this site.

Gear Present:

The former licence/lease holder has identified the following aquaculture gear that is currently present within the site: 40 backlines including rope, sinkers, pyramids and screw anchors. This gear is reported to be in operating condition. Following a Call for Proposals, the Department shall provide a successful proponent with contact information for the former licence/lease holder to offer the purchase of the aquaculture gear on site.

Site History:

The prior licence and lease AQ#0614 was first issued in June, 1992 and was subsequently renewed until January 2018.

This site was discontinued on January 1, 2018. As of October 24, 2023, the former licence/lease holder has not been issued a Certificate of Discharge pursuant to Section 62 of the Aquaculture Licence and Lease Regulations.

Performance Reviews Conducted by Administrator:

A performance review was conducted on the aquacultural operation of site AQ#0614, pursuant to Sections 71-72 of the *Aquaculture Licence and Lease Regulations* (the "Regulations"). Any concerns raised during the Performance Review have been added to the above site details.

Based on the performance review conducted above, AQ#0614 has been entered into the registry of aquaculture sites available for reallocation in the Province of Nova Scotia under Reference Number RE#9009.

Doc ID: AQ-DSR-TEM-07

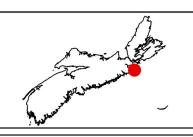
Version 1.0

Robert Ceschiutti	Date
Aquaculture Administrator	
Nova Scotia Department of Fisheries and Aquaculture	

Page 3 of 3

Encl. Site map

SCHEDULE A

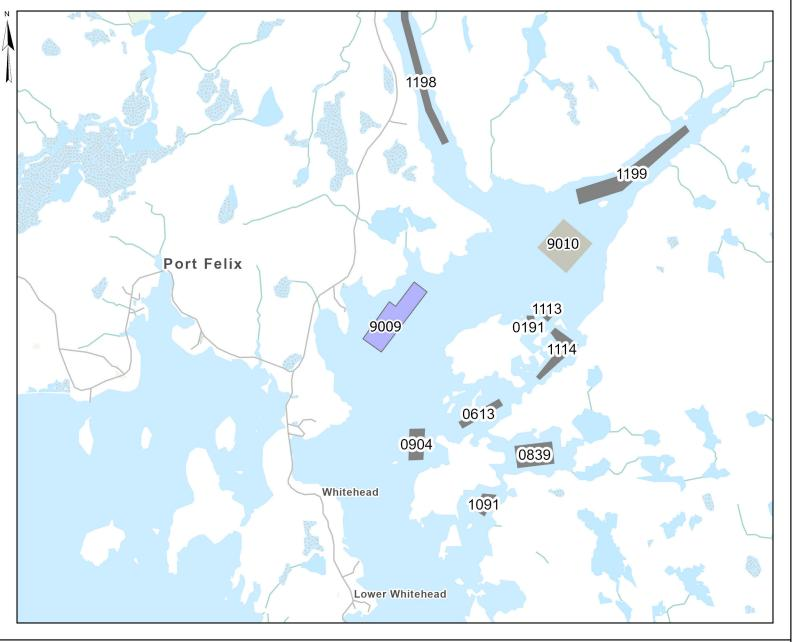


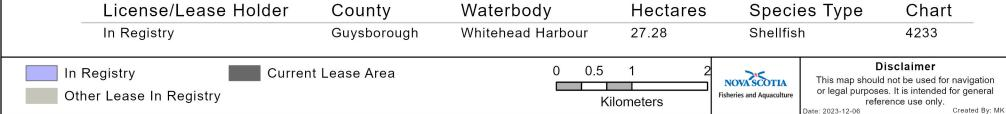
Aquaculture Site

9009

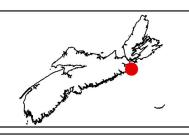
Corner	Latitude	Longitude		
1	45° 15' 34.982"	-61° 10' 7.909"		
2	45° 15' 30.595"	-61° 10' 0.229"		
3	45° 15' 5.274"	-61° 10' 28.803"		
4	45° 15' 11.117"	-61° 10' 39.814"		
5	45° 15' 26.797"	-61° 10' 23.217"		
6	45° 15' 24.709"	-61° 10' 19.509"		
Centre	45° 15' 18.472"	-61° 10' 21.957"		

DATUM NAD 83 CSRS UTM Zone 19 The above coordinates are not from a legal survey





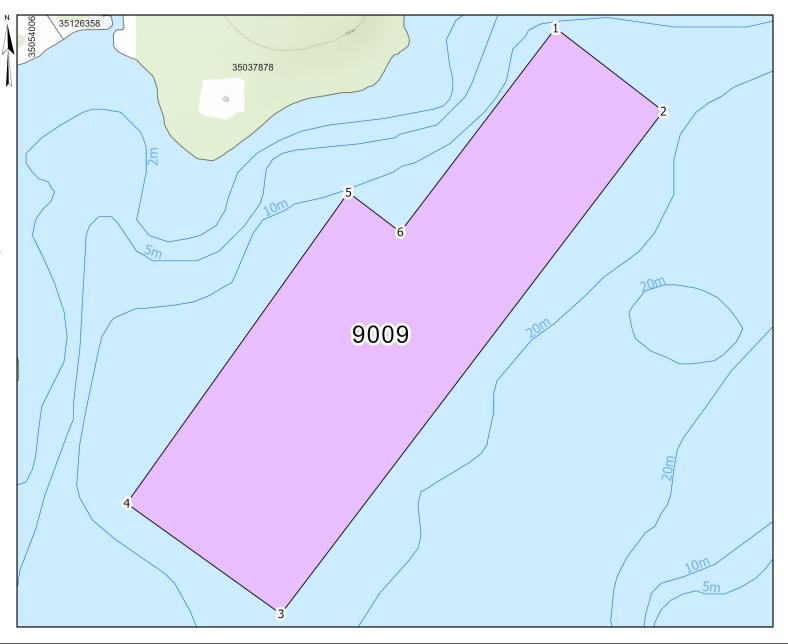
SCHEDULE A



Aquaculture Site 9009

Corner	Latitude	Longitude		
1	45° 15' 34.982"	-61° 10' 7.909"		
2	45° 15' 30.595"	-61° 10' 0.229"		
3	45° 15' 5.274"	-61° 10' 28.803"		
4	45° 15' 11.117"	-61° 10' 39.814"		
5	45° 15' 26.797"	-61° 10' 23.217"		
6	45° 15' 24.709"	-61° 10' 19.509"		
Centre	45° 15' 18.472"	-61° 10' 21.957"		

DATUM NAD 83 CSRS UTM Zone 19
The above coordinates are not from a legal survey



License/Lease Holder	County	Waterbody	Hectares	Species	s Type Chart
In Registry	Guysborough	Whitehead Harbour	27.28	Shellfish	4233
Registry rrent Issued Lease		0 60 120	240 360		Disclaimer This map should not be used for navigation or legal purposes. It is intended for general reference use only

Meters

Province of Nova Scotia, Esri, HERE, Garmin, USGS, AAFC, NRCan

or legal purposes. It is intended for general reference use only.