

Pb

LEGEND

Sample number ..... e.g. year sequential number  
82-1-025 location group  
Analytical value in p.p.m. (unless otherwise specified) ... e.g. 106

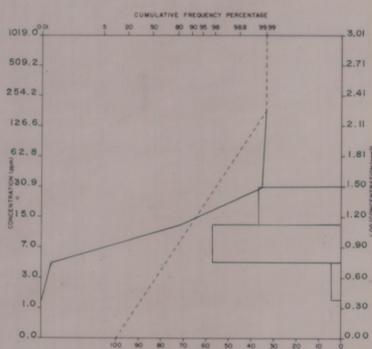
Geochemical Sample Medium

- Stream sediment, sieved
- Stream sediment, unsieved
- Lake sediment
- Heavy mineral / panned concentrate
- Soil
- Rock
- Peat
- Till
- Other

Note: Two (2) sample numbers per sample location indicates duplicate sample site... e.g. 82-1-025,026

N.R. = No Results

HISTOGRAM AND BASIC STATISTICS



Note: Only data within this 1:50,000 sheet is included.

Average: 21.56  
Number of samples: 53  
Standard deviation: 7.14  
Range: 3.00 - 1020.00  
Detection limit: 2 ppm

Sample collection and Geochemistry: P.J. Rogers and M.A. MacDonald

Analyses: Chemex Laboratories Ltd., North Vancouver, B.C.

Sample digestion: Hot HNO<sub>3</sub>-HCl Extraction

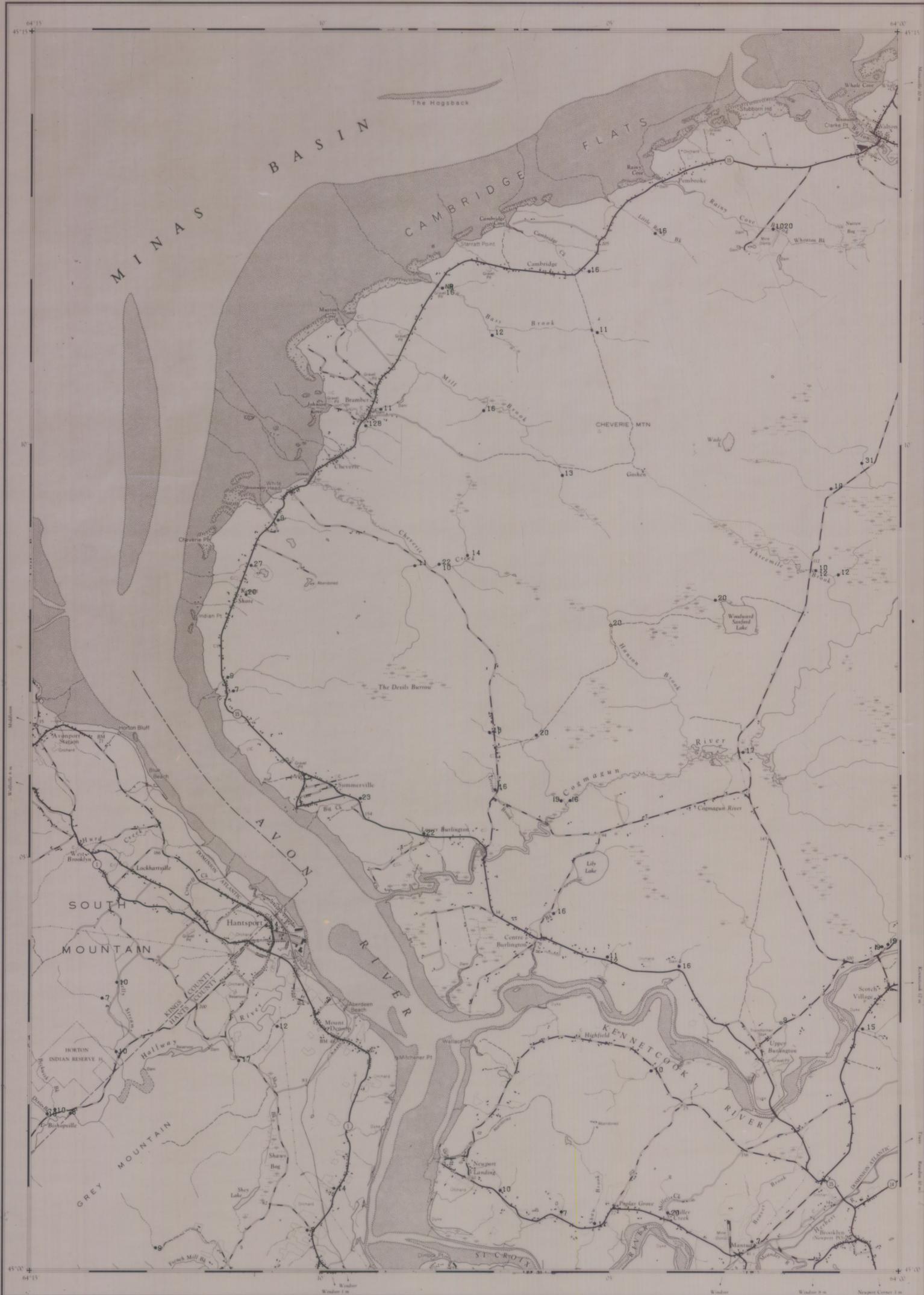
Analytical technique: Air - Acetylene AAS

Cartography: P.A. Lombard

TABLAU D'ADJONNEMENT DU SYSTEME NATIONAL DE REFERENCE CARTOGRAPHIQUE


21H/7	21H/8	11E/5
21H/2	21H/1E	11E/4
21A/15	21A/16	11D/13

INDEX TO ADJOINING MAPS OF THE NATIONAL TOPOGRAPHIC SYSTEM



WOLFVILLE  
NOVA SCOTIA

SCALE 1:50,000 ÉCHELLE



CONTOUR INTERVAL 50 FEET  
Elevations in Feet above Mean Sea Level  
North American Datum 1927  
Transverse Mercator Projection

ÉQUIDISTANCE DES COURBES 50 PIEDS  
Élevations en pieds au-dessus du niveau moyen de la mer  
Réseau géodésique nord-américain unifié (1927)  
Projection transverse de Mercator

- Roads: hard surface, all weather; gravel, aggregate, loose surface; dirt track; rail or portage; Railway, normal gauge, single track; horizontal control point, with elevation; bench mark, with elevation
- Rivers: normal gauge, single track; horizontal control point, with elevation; bench mark, with elevation
- Other: ...

- Barrage: ...
- Canal: ...
- Dam: ...
- Dike: ...
- Drainage: ...
- Electricity: ...
- Gas: ...
- Highway: ...
- Lightning: ...
- Power transmission line: ...
- Rail: ...
- Telephone: ...
- Water: ...

Compiled 1984 by the SURVEYS AND MAPPING BRANCH, DEPARTMENT OF ENERGY, MINES AND RESOURCES, from aerial photographs taken in 1950. Field survey 1967. Contact 1984. Printed 1987.

Révisé en 1984 par la DIRECTION DES LEVÉS ET DE LA CARTOGRAPHIE, MINISTÈRE DE L'ÉNERGIE, DES MINES ET DES RESSOURCES, à partir de photographies aériennes prises en 1950. Levé sur le terrain en 1967. Mise à jour en 1984. Imprimé en 1987.

Copies may be obtained from the Map Distribution Office, Department of Energy, Mines and Resources, Ottawa.

Ces cartes sont en vente au Bureau de distribution des cartes, Ministère de l'Énergie, des Mines et des Ressources, Ottawa.

OPEN FILE  
DOSSIER PUBLIC  
1264  
Geological  
Survey  
Commission  
Géologique  
Ottawa

OPEN FILE  
OFM 86-23  
Nova Scotia  
Department of  
Mines and Energy